

### REGULAR MEETING AGENDA

June 12, 2024

## AGENDA LETTER



June 5, 2024

Board of Supervisors
Sunshine Water Control District

### **ATTENDEES:**

Please identify yourself each time you speak to facilitate accurate transcription of meeting minutes.

#### **Dear Board Members:**

The Board of Supervisors of the Sunshine Water Control District will hold a Regular Meeting on June 12, 2024 at 6:30 p.m., at Sartory Hall, 10150 NW 29th Street, Coral Springs, Florida 33065. The agenda is as follows:

- 1. Call to Order
- 2. Roll Call
- 3. Pledge of Allegiance
- 4. Public Comments [3-Minute Time Limit] (Comments should be made from the microphone to ensure recording. Please state your name prior to speaking.)
- 5. Approval of Access and Maintenance Easement Agreement for District Right-of-Way
- 6. Acceptance of Unaudited Financial Statements as of April 30, 2024
- 7. Approval of May 8, 2024 Regular Meeting Minutes
- 8. Supervisors' Communications
- 9. Staff Reports
  - A. District Counsel: Lewis, Longman & Walker, P.A.
    - Memorandum: Cooperative Purchasing
  - B. District Engineer: *Craig A. Smith & Associates* 
    - I. Presentation: Monthly Engineer's Report
    - II. Permit Application(s)
      - Comcast Canal RR East of NW 120<sup>th</sup> Ave & West of Coral Ridge Drive
  - C. District Engineering Consultant: John McKune
  - D. District Field Supervisor: Cory Selchan

Board of Supervisors Sunshine Water Control District June 12, 2024, Regular Meeting Agenda Page 2

- E. District Manager: Wrathell, Hunt & Associates, LLC
  - Consideration of Obstruction Removal Agreement for 8976 NW 25 Ct.
     Coral Springs, FL 33065
  - NEXT MEETING: July 10, 2024 at 6:30 PM
    - QUORUM CHECK

JOE MORERA	☐ IN PERSON	☐ PHONE	☐ No
IVAN ORTIZ	IN PERSON	PHONE	<b>N</b> o
CAROL SMITH	IN PERSON	PHONE	☐ No

- 10. Public Comments
- 11. Adjournment

Should you have any questions, please contact me directly at (561) 512-9027.

Sincerely,

Jamie Sanchez District Manager FOR BOARD MEMBERS AND STAFF TO ATTEND BY TELEPHONE

CALL-IN NUMBER: 1-888-354-0094 PARTICIPANT PASSCODE: 131 733 0895



Reply To: West Palm Beach

#### **MEMORANDUM**

TO: Board of Supervisors, Sunshine Water Control District

FROM: Janice Rustin, Esq.

DATE: June 3, 2024

SUBJECT: Approval of Access and Maintenance Easement Agreement for District Right-of-Way

FOF Coral Springs Owner, LLC ("Owner") owns property located at 12640 Wiles Road that is adjacent to the District right-of-way for Canal R-R. The Owner has requested an access easement over the District right-of-way to install drainage and utility lines and to pave the area to facilitate vehicular and pedestrian access to its property.

Pursuant to the attached Access and Maintenance Easement agreement, the District agrees to grant an easement to the Owner to be used for the installation in the easement area of pipes, fill, drainage lines, and utility lines, landscaping, paving for pedestrian and vehicular traffic in accordance with engineering plans that have been approved by the District engineer. The Owner further agrees to maintain all surface level and above ground improvements that it constructed in the easement area.

In addition, if the District has to obtain access to the easement area in order to perform maintenance of District facilities, the District agrees to provide reasonable notice to the Owner and its tenant before entering the easement area. During such maintenance activities, the District agrees not to restrict vehicular or pedestrian access to the easement area and to restore the area to its original condition.

Finally, the Owner agrees to indemnify and hold the District harmless for all liabilities related to the construction of improvements and the public's use of the area.

This Access and Maintenance Easement agreement has been approved as to form and legal sufficiency.

01862158-1

**JACKSONVILLE** 245 Riverside Ave. Suite 510 Jacksonville, Florida 32202 T: 904.353.6410 F: 904.353.7619

ST. PETERSBURG 100 Second Ave., South Suite 501-S St. Petersburg, Florida 33701 T: 727.245.0820 F: 727.290.4057

**TALLAHASSEE** 106 East College Avenue Suite 1500 Tallahassee, Florida 32301 T: 850.222.5702

F: 850.224.9242

**TAMPA** 301 West Platt St. Suite A364 Tampa, Florida 33606 T: 813.775.2331

WEST PALM BEACH 360 South Rosemary Ave. **Suite 1100** West Palm Beach, FL 33401 T: 561.640.0820 F: 561.640.8202

# UNAUDITED FINANCIAL STATEMENTS

SUNSHINE
WATER CONTROL DISTRICT
FINANCIAL STATEMENTS
UNAUDITED
APRIL 30, 2024

## SUNSHINE WATER CONTROL DISTRICT BALANCE SHEET GOVERNMENTAL FUNDS APRIL 30, 2024

		Debt Service	Total
	General	Fund	Governmental
	Fund	Series 2021	Funds
ASSETS			
Centennial Bank	\$ 5,181,489	\$ -	\$ 5,181,489
Centennial Bank - escrow	82,499	-	82,499
DS - Series 2021	-	1,231,034	1,231,034
Investments			
State Board of Administration			
A Investment account	5,602	-	5,602
A Bank maintenance reserve account	2,935	-	2,935
A Renewal & replacement reserve account	2,184	-	2,184
A Equipment replacement reserve account	231	-	231
Centennial Bank - MMA	262,078	-	262,078
FineMark Bank - MMA	40,623	-	40,623
Bank United - MMA	250,000	-	250,000
Bank United - ICS	10,365,441	-	10,365,441
Iberia Bank - MMA	5,561	-	5,561
Due from general fund	-	1,001	1,001
Due from other soures	2,173	-	2,173
Total assets	\$16,200,816	\$ 1,232,035	\$ 17,432,851
LIABILITIES			
Liabilities:			
Retainage payable	\$ 23,281	\$ -	\$ 23,281
Due to debt service	1,001	-	1,001
Deposits payable/trash bonds	239,500	-	239,500
Cost recovery deposits	52,879	-	52,879
Total liabilities	316,661	-	316,661
FUND BALANCES			
Assigned:			
3 months working capital	575,077	-	575,077
Disaster recovery	3,500,000	-	3,500,000
Truck replacement	180,000	-	180,000
Restricted for			
Debt service	-	1,232,035	1,232,035
Unassigned	11,629,078		11,629,078
Total fund balances	15,884,155	1,232,035	17,116,190
Total liabilities and fund balances	\$16,200,816	\$ 1,232,035	\$ 17,432,851

### SUNSHINE

### WATER CONTROL DISTRICT STATEMENT OF REVENUES, EXPENDITURES, AND CHANGES IN FUND BALANCES GENERAL FUND

### FOR THE PERIOD ENDED APRIL 30, 2024

	Current Month	Year to Date	Adopted Budget	% of Budget
REVENUES	WOHUT	Date	Daaget	Daaget
Assessments	\$ 157,601	\$ 3,575,977	\$ 3,727,751	96%
Interest and miscellaneous	42,968	299,989	9,000	3333%
Permit review fees	-	1,050	2,450	43%
Cost recovery	-	-	17,500	0%
Total revenues	200,569	3,877,016	3,756,701	103%
EXPENDITURES				
Administrative				
Supervisors	300	1,000	1,938	52%
Supervisor health care benefits	-	4,615	25,000	18%
Supervisors reimbursement	-	-	7,500	0%
Management/accounting/recording	5,642	39,494	67,706	58%
DSF & CPF accounting	1,318	9,226	15,816	58%
Dissemination fee	83	583	1,000	58%
Arbitrage rebate calculation	-	-	750	0%
Trustee	-	3,000	5,000	60%
Audit	-	-	11,500	0%
Legal	10,879	25,084	95,000	26%
Legal - legislative representation	2,667	8,000	24,000	33%
Retirement plan consulting	-	513	10,000	5%
Human resource services	648	4,541	7,784	58%
Communication	-	-	7,500	0%
Dues/subscriptions	-	4,675	4,500	104%
Rent - operations facility	-	25,064	50,126	50%
nsurance	-	25,997	27,630	94%
Legal advertising	409	732	2,500	29%
Office supplies and expenses	-	385	1,500	26%
Postage	97	610	1,200	51%
Postage-ROW clearing	-	-	500	0%
Printing and binding	116	817	1,400	58%
Website	-	705	3,000	24%
ADA website compliance	-	-	210	0%
Contingencies Total administrative expenses	22,159	1,030 156,071	5,000 378,060	21% 41%
Total autilitistiative expenses	22,139	130,071	370,000	4170
Field operations				
Salaries and wages	31,770	248,267	469,439	53%
FICA taxes	2,449	19,321	35,912	54%
Special pay	-	1,451	2,000	73%
Bonus program	<u>-</u>	-	2,500	0%
401a retirement plan	5,671	27,467	46,944	59%
Health insurance	16,801	117,270	373,750	31%
Workers' compensation insurance	<b>-</b>	11,908	16,500	72%
Engineering	1,619	6,341	100,000	6%
Engineering - capital outlay ps1 & ps2	46,895	126,795	-	N/A
Engineering - capital outlay NW 123 ave	-	5,775	85,000	7%
Engineering - capital outlay University drive	-	-	100,000	0%
Engineering - telemetry	-	-	75,500	0%
Engineering - wofo phase 3		-	340,000	0%
Consulting engineer services	<b>-</b>	<b>-</b>	25,000	0%
Cost recovery	262	4,350	17,500	25%
Water quality testing	-	2,506	5,224	48%
Telephone	-	255	1,800	14%

### SUNSHINE

### WATER CONTROL DISTRICT STATEMENT OF REVENUES, EXPENDITURES, AND CHANGES IN FUND BALANCES

### GENERAL FUND FOR THE PERIOD ENDED APRIL 30, 2024

	Current	Year to	Adopted	% of
Elt	Month	Date	Budget	Budget
Electric	10,681	41,103	85,000	48%
Insurance	-	67,237	89,438	75%
Repairs and maintenance		F 400	75.000	70/
Canal banks	-	5,190	75,000	7%
Canal dredging	-	4.050	50,000	0%
Culvert inspection & cleaning	-	4,250	100,000	4%
Dumpster service	-	8,074	13,000	62%
Truck, tractor and generator	3,839	14,985	32,000	47%
Other	-	2,588	10,000	26%
Operating supplies				
Chemicals	42,364	51,580	90,000	57%
Fuel	-	4,819	20,000	24%
Fuel-pump station generator	-	-	50,000	0%
Triploid carp	-	-	19,755	0%
Uniforms	116	912	3,217	28%
Other	-	721	4,000	18%
Permit fees, licenses, schools	-	680	5,000	14%
Capital outlay - NW 123 Ave	-	-	200,000	0%
Capital outlay - University drive	-	-	150,000	0%
Capital outlay - telemetry	-	-	340,000	0%
Capital outlay - wofc phase 3	-	-	2,500,000	0%
Field equipment	-	1,539	35,000	4%
Pump station telemetry	599	3,095	40,000	8%
Contingencies	-	-	5,000	0%
Total field operations	163,066	778,479	5,613,479	14%
Other fees and charges	<u> </u>	· · · · · · · · · · · · · · · · · · ·		•
Tax collector	1,532	35,693	38,831	92%
Property appraiser	1,532	35,693	38,831	92%
Property tax bills - fire & EMS assessment	-	40	100	40%
Total other fees & charges	3,064	71,426	77,762	92%
Total expenditures	188,289	1,005,976	6,069,301	17%
Excess/(deficiency) of revenues				
over/(under) expenditures	12,280	2,871,040	(2,312,600)	
() <del></del>	-,	_, _ , _ , _ , _ ,	(=,= :=,= :=)	
Fund balance - beginning	15,871,875	13,013,115	11,721,524	
Fund balance - ending	-,- ,	-,,	, ,-	
Assigned:				
3 months working capital	1,760,312	1,760,312	1,760,312	
Disaster recovery	3,500,000	3,500,000	3,500,000	
Truck replacement	180,000	180,000	180,000	
Unassigned	10,443,843	10,443,843	5,155,520	
Total fund balance - ending	\$ 15,884,155	\$15,884,155	\$ 9,408,924	•
. 215 Idira balarioo oriding	Ψ 10,001,100	ψ 10,00 i, 100	Ψ 0,100,024	•

# SUNSHINE WATER CONTROL DISTRICT STATEMENT OF REVENUES, EXPENDITURES, AND CHANGES IN FUND BALANCES DEBT SERVICE FUND SERIES 2021 FOR THE PERIOD ENDED APRIL 30, 2024

	Current Month	,	Year To Date	Adopted Budget	% of Budget
REVENUES					
Assessment levy: on-roll	\$ 35,869	\$	813,879	\$ 848,359	96%
Interest	4,984		21,178	-	N/A
Total revenues	40,853		835,057	 848,359	98%
EXPENDITURES					
Debt service					
Principal	-		_	490,000	0%
Interest	-		174,079	348,158	50%
Total debt service	-		174,079	838,158	21%
Other fees and charges					
Tax collector	349		8,123	8,837	92%
Property appraiser	349		8,124	8,837	92%
Total other fees and charges	698		16,247	17,674	92%
Total expenditures	698		190,326	855,832	22%
Excess/(deficiency) of revenues					
over/(under) expenditures	40,155		644,731	(7,473)	
Fund balances - beginning	1,191,880		587,304	570,220	
Fund balances - ending	1,232,035	\$	1,232,035	\$ 562,747	

### **SUNSHINE**

Water Control District Special Assessment Revenue Refunding Bonds, Series 2021 \$12,010,000

### **Debt Service Schedule**

Date	Principal	Coupon	Interest	Total P+I
11/01/2022		-	181,246.25	181,246.25
05/01/2023	470,000.00	3.050%	181,246.25	651,246.25
11/01/2023	-	-	174,078.75	174,078.75
05/01/2024	490,000.00	3.050%	174,078.75	664,078.75
11/01/2024	-	-	166,606.25	166,606.25
05/01/2025	500,000.00	3.050%	166,606.25	666,606.25
11/01/2025	-	-	158,981.25	158,981.25
05/01/2026	515,000.00	3.050%	158,981.25	673,981.25
11/01/2026	-	-	151,127.50	151,127.50
05/01/2027	530,000.00	3.050%	151,127.50	681,127.50
11/01/2027	· -	-	143,045.00	143,045.00
05/01/2028	550,000.00	3.050%	143,045.00	693,045.00
11/01/2028	-	-	134,657.50	134,657.50
05/01/2029	565,000.00	3.050%	134,657.50	699,657.50
11/01/2029	· -	-	126,041.25	126,041.25
05/01/2030	585,000.00	3.050%	126,041.25	711,041.25
11/01/2030	· -	-	117,120.00	117,120.00
05/01/2031	600,000.00	3.050%	117,120.00	717,120.00
11/01/2031	· -	-	107,970.00	107,970.00
05/01/2032	615,000.00	3.050%	107,970.00	722,970.00
11/01/2032	· -	-	98,591.25	98,591.25
05/01/2033	635,000.00	3.050%	98,591.25	733,591.25
11/01/2033	, <u>-</u>	<del>-</del>	88,907.50	88,907.50
05/01/2034	655,000.00	3.050%	88,907.50	743,907.50
11/01/2034	· <u>-</u>	-	78,918.75	78,918.75
05/01/2035	675,000.00	3.050%	78,918.75	753,918.75
11/01/2035	, <u>-</u>	<del>-</del>	68,625.00	68,625.00
05/01/2036	690,000.00	3.050%	68,625.00	758,625.00
11/01/2036	, <u>-</u>	<del>-</del>	58,102.50	58,102.50
05/01/2037	720,000.00	3.050%	58,102.50	778,102.50
11/01/2037		<del>-</del>	47,122.50	47,122.50
05/01/2038	735,000.00	3.050%	47,122.50	782,122.50
11/01/2038		-	35,913.75	35,913.75
05/01/2039	760,000.00	3.050%	35,913.75	795,913.75
11/01/2039	<del>-</del>		24,323.75	24,323.75
05/01/2040	785,000.00	3.050%	24,323.75	809,323.75
11/01/2040	-	-	12,352.50	12,352.50
05/01/2041	810,000.00	3.050%	12,352.50	822,352.50
Total	\$11,885,000.00	-	\$3,947,462.50	\$15,832,462.50

## MINUTES

### **DRAFT**

1 2 3	MINUTES OF N SUNSHINE WATER CO	
4	The Board of Supervisors of the Sunshine W	Vater Control District held a Regular Meeting
5	on May 8, 2024 at 6:30 p.m., at Sartory Hall, 10	2150 NW 29th Street, Coral Springs, Florida
6	33065.	
7		
8 9	Present were:	
10	Joe Morera	President
11	Ivan Ortiz	Vice President
12 13	Carol Smith	Secretary
14	Also present:	
15		
16	Jamie Sanchez	District Manager
17	Janice Rustin	District Counsel
18	Orlando Rubio	District Engineer
19 20 21	Cory Selchan	Field Superintendent
22 23	FIRST ORDER OF BUSINESS	Call to Order
24 25	Mr. Morera called the meeting to order at 6	i:33 p.m.
26 27	SECOND ORDER OF BUSINESS	Roll Call
28	All Supervisors were present in person.	
29		
30 31	THIRD ORDER OF BUSINESS	Pledge of Allegiance
32	All present recited the Pledge of Allegiance.	
33		
34 35 36 37 38	FOURTH ORDER OF BUSINESS	Public Comments [3-Minute Time Limit] (Comments should be made from the microphone to ensure recording. Please state your name prior to speaking.)
39	There were no public comments.	

FIFTH ORDER OF BUSINESS

Consideration of Resolution 2024-06, Approving a Proposed Budget for Fiscal Year 2024/2025 and Setting a Public Hearing Thereon Pursuant to Florida Law; Addressing Transmittal, Posting and Publication Requirements; Addressing Severability; and Providing an Effective

Date

Ms. Sanchez presented Resolution 2024-06 and read the title. She reviewed the

**DRAFT** 

pro

proposed Fiscal Year 2025 budget, highlighting any line item increases, decreases and adjustments, compared to the Fiscal Year 2024 budget, and explained the reasons for any changes.

Discussion ensued regarding the postage line item; field equipment, particularly new truck purchases for the District; and potential special meeting dates and times for the public hearing to adopt the budget.

The public hearing location is to be determined. Management will contact Sartory Hall and La Quinta about availability.

On MOTION by Ms. Smith and seconded by Mr. Ortiz, with all in favor, Resolution 2024-06, Approving a Proposed Budget for Fiscal Year 2024/2025 and Setting a Public Hearing Thereon Pursuant to Florida Law for September 12, 2024 at 5:30 p.m., at a location to be determined, Addressing Transmittal, Posting and Publication Requirements; Addressing Severability; and Providing an Effective Date, was adopted.

#### SIXTH ORDER OF BUSINESS

Consideration of Resolution 2024-07, Designating Dates, Times and Locations for Regular Meetings of the Board of Supervisors of the District for Fiscal Year 2024/2025 and Providing for an Effective Date

Ms. Sanchez presented Resolution 2024-07 and read the title.

77 78 79 80		Resolution 2024-07, Designating	Dates, Times and Locations for Regular ors of the District for Fiscal Year 2024/2025 was adopted.
81 82 83 84 85	SEVE	NTH ORDER OF BUSINESS	Acceptance of Unaudited Financial Statements as of March 31, 2024
86		Ms. Sanchez presented the Unaudit	ed Financial Statements as of March 31, 2024 and
87	confi	rmed that the percentage in the "Int	erest and miscellaneous" line item, on Page 2, is
88	corre	ct. Asked if the additional revenues o	an automatically be placed in a general fund, Ms.
89	Sanch	nez stated she will check with the Conti	roller and report her findings.
90			
91 92 93		On MOTION by Ms. Smith and sec Unaudited Financial Statements as	conded by Mr. Ortiz, with all in favor, the of March 31, 2024, were accepted.
94 95 96 97	EIGH <sup>*</sup>	TH ORDER OF BUSINESS  Ms. Sanchez presented the following	Approval of Minutes
98	A.	April 10, 2024 401(A) Committee Me	
99	A.	April 10, 2024 401(A) Committee Wi	eeung
100 101 102 103 104	В.	1	nded by Mr. Ortiz, with all in favor, the April g Minutes, as presented, were approved.
105			
106 107 108		On MOTION by Ms. Smith and second 10, 2024 Regular Meeting Minutes,	nded by Mr. Ortiz, with all in favor, the April as presented, were approved.
109 110 111	NINT	H ORDER OF BUSINESS	Supervisors' Communications
112		Ms. Smith noted the lack of rainfall	and asked if this is a good time to clean the canals.
113	Mr. S	Selchan stated the canals are maintain	ned daily; however, the dryness helps with aquatic

weeds. He discussed the impact of the dry season on the District's spraying program, the East Basin, the raw water wells and the West Basin.

Mr. Ortiz stated the dry season has been a blessing for his Church, which is undergoing a roof replacement. The church is in Coral Springs and several parishioners live within the District. The project is progressing nicely and is anticipated to be completed in four weeks. He invited all in attendance to the church's 55<sup>th</sup> anniversary celebration on June 1, 2024 at the Marriott, Heron Bay. Mr. Ortiz stated he will not be able to attend the July meeting. He wished everyone a Happy Memorial Day.

Mr. Morera wished all mothers a Happy Mother's Day and everyone a Happy Memorial Day. He reported that he was contacted by a Margate resident and forwarded the information to Mr. Selchan to follow up. Other than that, everything is quiet.

Mr. Morera asked about staffing and when information regarding an upcoming project will be sent to residents who will be impacted by the work. Mr. Selchan stated there are currently seven crewmembers, including himself. Ms. Sanchez stated the information will be sent to residents at the end of June. Mr. Morera thanked everyone for their hard work.

#### **TENTH ORDER OF BUSINESS**

### Staff Reports

#### A. District Counsel: Lewis, Longman & Walker, P.A.

Ms. Rustin reported that, in response to Mr. Selchan's inquiry regarding the West Outfall Canal Project, she reviewed the Agreement in the packet and made a few minor changes with respect to the Notary law and indemnification. The packet has three sample agreements. One option is if the District will do the clearing, another option is if the owner will do the clearing and a third option is if the District and the owner negotiate an alternative as to what can stay and what will go. She recommended removing Option 3. However, if Option 3 is chosen, a temporary agreement should be set up, wherein the owner must contact the District to negotiate and adjust the agreement accordingly.

Mr. Selchan stated he is comfortable with Ms. Rustin's recommendation and will evaluate it on a case-by-case basis. Mr. Morera stated he would like to take a field trip to the location with Mr. Selchan and concurred with the position that a resident has to be in

exceptional circumstances in order to create a deviation from what the District offers and, as much as the District is willing is accommodate, there needs to be an equal application of the guidelines.

Ms. Rustin stated that she is coordinating with Mr. Orlando on an easement agreement that will be presented at the June meeting.

- B. District Engineer: Craig A. Smith & Associates
  - I. Presentation: Monthly Engineer's Report

Mr. Rubio presented the Monthly Engineer's Report and provided updates on the Pump Station 3 (PS3) replacement and the West Outfall Canal Phase 3 Project.

- Consideration: Craig A. Smith & Associates Proposal No. OCASA-0353B for Professional
   Services for Surveying, Engineering Design, Permitting, & Bidding PS3 Site Lake
   Cross Sections
  - This item was an addition to the agenda.

On MOTION by Ms. Smith and seconded by Mr. Ortiz, with all in favor, Craig A. Smith & Associates Proposal No. OCASA-0353B for professional services for surveying, engineering design, permitting and bidding related to the PS3 Site – Lake Cross sections, in a not-to-exceed amount of \$9,675, was approved.

- II. Permit Application(s)
- FPL Right-of-Way Permit No 2024-02- Permit Extension Request

Mr. Rubio presented the FPL ROW permit extension request for an additional 180 days and recommended approval.

#### Mr. Ortiz exited the meeting.

Mr. Selchan explained that this is related to a public sidewalk that is going to be part of the Everglades Loop and the City had a few concerns. All the other culverts in the City were founded many years ago; this is something new and the District is allowing the City to culvert it. He noted, as Mr. Rubio stated, when the District allows another entity to use its ROW, there is an agreement that the entity will be responsible for the above-ground work and any sidewalk

174	trip hazards. The agreement is in writing, which protects the District from liability if anyone is
175	injured.

- Mr. Rubio stated he was contacted by Sun-Tech Engineering regarding Amera

  Development; apparently, they have other plans on how to make up their lost storage. Mr.
- 178 Rubio requested and is awaiting detailed information regarding this.
- 179 C. District Engineering Consultant: John McKune
- There was no report.
- 181 D. District Field Supervisor: Cory Selchan
- 182 Mr. Selchan reported the following:
- There has been little to no rainfall in the past month; the District's water levels are falling rapidly. Crews will likely be opening the bypass structure at the pump station to allow for some re-charging into the East Basin to preserve the wildlife and to provide irrigation for lawn watering.
- A crew was dispatched to Margate to cut an unknown lock off the gate. Area residents appeared and were either pleased or upset about the gate. The lock was cut and residents were notified that, if they need to remove their belongings, they should do so presently, as the gate will be secured and not be left opened.
- Temperatures are rising and the water levels are dropping, causing the weeds and discarded debris in the canals to be visible. Crews are maintaining the canals daily.
- 193 > Scheduling a meeting with employees and Mr. Larsen, of NFP, is underway.
- 194 Ms. Sanchez stated the FPL ROW permit for the permit extension was not approved.

195

196

197

198 199

200201

On MOTION by Ms. Smith and seconded by Mr. Morera, with all in favor, the Extension Request for CAS Project No. 15-1826 FPL Right-of-Way Permit No. 2024-02, for an additional 180 days, for directional bore installation of 170 LF of 2-6" conduits under the SWCD East Outfall Canal, subject to all previously approved plans and permit conditions remaining in full force and effect and the Special Conditions set forth in the original recommendation letter, was approved.

202203204

205

E. District Manager: Wrathell, Hunt & Associates, LLC

206	Ms. Sanchez reported that she recently received an email from the Ethics Commission		
207	about filing Form 1.		
208	Ms. Smith stated that she did not receive an email. Ms. Sanchez suggested checking the		
209	spam folder to see if the email is there and, if the link provided has expired, Ms. Smith should		
210	contact Management's office to be sent a new link.		
211	Discussion ensued regarding the Form 1 filing requirement, Form 6, the Commission on		
212	Ethics and online course options to fulfill the required annual four hours of ethics training.		
213	Ms. Sanchez will forward free videos of ethics training coursework to Supervisors.		
214	• NEXT MEETING: June 12, 2024 at 6:30 PM		
215	O QUORUM CHECK		
216			
217 218 219	There were no members of the public present.		
220	There were no members of the public present.		
221 222	TWELFTH ORDER OF BUSINESS Adjournment		
223 224	On MOTION by Ms. Smith and seconded by Mr. Morera, with all in favor, the Meeting adjourned at 7:57 p.m.		
225			
226 227			
228			
229			
230	[SIGNATURES APPEAR ON THE FOLLOWING PAGE]		

231		
232		
233		
234		
235		
236	Secretary/Assistant Secretary	President/Vice President

**DRAFT** 

May 8, 2024

SUNSHINE WATER CONTROL DISTRICT

# STAFF REPORTS A



Reply To: West Palm Beach

### **MEMORANDUM**

TO: Sunshine Water Control District, Board of Supervisors

FROM: Janice Rustin

DATE: June 6, 2024

SUBJECT: District Participation in Cooperative Purchasing Programs

A question has been raised as to whether the District can purchase goods and services from a private purchasing cooperative program in lieu of using a formal competitive bidding procedure. In sum, Florida law permits special districts to purchase items using agreements from purchasing cooperative programs, subject to the limitations described below.

A purchasing cooperative program is a service that offers government agencies the ability to purchase goods and services based on existing contracts that were competitive procured by another government agency ("piggyback agreements"). Some programs also include the ability to buy items such as vehicles from state or federal term contracts, where multiple governmental agencies combine their buying requirements onto a single contract in order to get a volume discount. The programs may be operated by the state agencies, such as the Florida Sheriff's Association, or by private companies, such as TIPS, NASPO, ValuePoint, or Omnia. Cooperative purchasing programs provide an alternative to competitive bidding procedures and can help the District obtain needed items more quickly, with less staff time.

Florida law expressly allows special districts to purchase most goods and services using piggyback agreements from other special districts, cities, and/or counties as long as the agreement complies with general law. However, a District cannot use a piggyback agreement as the basis for a contract for professional services such as engineering and architectural services that are obtained pursuant to the Consultants' Competitive Negotiation Act. See. F.S. § 189.085. Chapter 189 does not address special

01862158-1

JACKSONVILLE 245 Riverside Ave. Suite 510 Jacksonville, Florida 32202 T: 904.353.6410 F: 904.353.7619 **ST. PETERSBURG**100 Second Ave., South
Suite 501-S
St. Petersburg, Florida 33701
T: 727.245.0820
F: 727.290.4057

TALLAHASSEE 106 East College Avenue Suite 1500 Tallahassee, Florida 32301 T: 850.222.5702 F: 850.224.9242 **TAMPA**301 West Platt St.
Suite A364
Tampa, Florida 33606
T: 813.775.2331

WEST PALM BEACH 360 South Rosemary Ave. Suite 1100 West Palm Beach, FL 33401 T: 561.640.0820 F: 561.640.8202 June 6, 2024 Page 2

district's ability to use state term contracts, but many Florida special districts have adopted policies permitting the use of state term contracts to purchase goods or services for district use.

If the Board elects to participate in a purchasing cooperative program, it is recommended that it purchase goods and services from piggyback agreements procured by Florida local governments or from Florida state term contracts. These local agreements will most likely comply with Florida law, including the Public Records Act, the Prompt Payment Act, scrutinized companies' prohibitions, and the Florida Code of Ethics provisions related to anti-lobbying and conflicts of interest. In the event the District desires to use a piggyback agreement from another state, the agreement may have to be amended to address the requirements of Florida law.

# STAFF REPORTS BI



June 5, 2024

Board of Supervisors Sunshine Water Control District (via e-mail) 2300 Glades Road, Suite 410W Boca Raton, Florida 33073

RE: SUNSHINE WATER CONTROL DISTRICT – JUNE MONTHLY ENGINEER'S REPORT (MER)

May 8, 2024 – June 5, 2024 CAS PROJECT NO. 15-1826

Dear Board of Supervisors:

Craig A. Smith & Associates, Inc. (CAS) is pleased to provide you with the MER summarizing activity performed by our team on behalf of SWCD during the referenced period including future work. Anything of significance or modifications occurring after this writing will be brought up at the June 12, 2024 BOS meeting.

Obtaining timely and competitive construction price proposals from qualified contractors has been a common goal of CAS & the SWCD. The Interlocal Purchasing System (TIPS) <u>TIPS-USA</u>; <u>https://www.tips-usa.com/index.cfm</u> provides a process to eliminate purchasing related issues for governmental entities. "The Interlocal Purchasing System, better known as, TIPS Purchasing Cooperative, began in 2002 as a small regional cooperative of the <u>Region 8 Education Service Center</u>. While the cooperative has far exceeded the initial vision, Region 8 ESC has maintained its role as the Lead Agency for what is now a national operation."











Board of Supervisors - June 12, 2024 Board Meeting

RE: SUNSHINE WATER CONTROL DISTRICT - MONTHLY ENGINEER'S REPORT (MER)

Page | 2

There is no cost to become a member of TIPS and membership includes the following entities.

- **Education** K-12 School Districts, Charter Schools, Universities, Private Schools, Colleges, Special Education Districts, etc.
- **Government** Cities, Counties, States & State Agencies, Federal Agencies, Emergency Service Districts, Park & Water Districts, Native American Tribes, Transportation Authorities, etc.
- Non-Profit Churches, Hospitals, Nursing Homes, Member Associations, Charitable Organizations, etc.

For example, CAS has used a consultant that works under the TIPS process for a City of Belle Glade project. Basically, the consultant obtains pricing from CAS recommended contractors and/or other qualified contractors. CAS provides the specifications, plans, bid form, etc. The price proposal must be equal or less than the pricing checked against RSMeans cost data to be considered competitive and the pricing is verified by a 3<sup>rd</sup> party under TIPS.

#### "About RSMeans data from Gordian

### https://www.rsmeans.com/

In the construction industry, RSMeans data is synonymous with detailed costs. It has been for decades. Robert Snow Means was a Civil Engineer who kept meticulous construction costs in a series of leather-bound books he made at his kitchen table. By the early 1940s, his peers were so impressed by his tracking of equipment, material and labor costs they began offering to buy his homemade "cost books."

Today, RSMeans data is offered by Gordian. The database contains more than 92,000 line items and cost engineers spend more than 30,000 hours researching and validating the costs every year. The cost information is still available in books but is also accessible via CD and our dynamic estimating software."

As this has the potential to save on bid advertising costs, time due to the bid process, and ultimately provides competitive pricing, CAS recommends the SWCD become a member of TIPS as there is no cost for membership.

#### **Pump Station 3 Replacement**

CAS Surveying of the lake is completed and plans are under development to reflect the lake bank modifications. Permitting to SFWMD forthcoming.

#### **WOFC Phase 3**

Quantities and estimate are under development. Permitting to Broward County forthcoming.

Board of Supervisors - June 12, 2024 Board Meeting

RE: SUNSHINE WATER CONTROL DISTRICT - MONTHLY ENGINEER'S REPORT (MER)

Page | 3

#### Right-of-way Permitting

Recommended is the approval of a ROW permit to AT&T as submitted via DraftPros, Inc for a trench installation consisting 1-69 LF of 2" HDPE Conduit & 1-70 LF of 4" PVC Conduit under SWCD Canal "RR" East of NW 120th Ave & West of Cora Ridge Dr, respectively.

As stated last month, the work authorized under three ROW Permits issued to Foundry Commercial Acquisition, LLC has been completed per the permittee's consultant. Engineering certifications have been submitted for the latter two for review and field visit(s) were performed a few weeks and punch list items were coordinated with the consultants.

In addition, under ROW Permit No. 2022-13 authorized the installation of a culvert on Canal "RR" to grant the permittee access to their site to the south and it was decided to require an access and maintenance easement agreement be executed to define maintenance responsibilities for each party (SWCD & Foundry). As such, the legal instrument has been prepared by the permittee's attorney and reviewed by the SWCD's attorney and coordinated with CAS. Recommended is the execution of the easement as presented by Ms. Janice Rustin, Atty, of Lewis Longman & Walker, LLC.

Lastly, applications for Sportsplex Park Improvements and Westchester Area stormwater improvements have been submitted for review and both are City projects.

As always, we continue to look forward to working with the SWCD staff on current and future important projects. Should there be any questions, I can be reached at the letterhead numbers shown or by electronic mail at <a href="mailto:orubio@craigasmith.com">orubio@craigasmith.com</a>.

Sincerely,

**CRAIG A. SMITH & ASSOCIATES** 

Orlando A. Rubio, PE VP - Stormwater Engineering

Enc: ROW Permit Recommendation AT&T

cc via e-mail: SWCD - Cory Selchan, District Superintendent; WHA - Jamie Sanchez, Daphne Gillyard, Gianna Denofrio, Caryn Kupiec; CAS -

Stephen C. Smith, PE

# STAFF REPORTS BII



June 3, 2024

**Board of Supervisors** Sunshine Water Control District 2300 Glades Road, Suite 410W Boca Raton, Florida 33073

RE: SWCD RIGHT-OF-WAY (ROW) PERMIT APPLICATION

Trench installation: 1 - 69 LF of 2" HDPE Conduit & 1 - 70 LF of 4" PVC Conduit under

SWCD Canal "RR" East of NW 120th Ave & West of Cora Ridge Dr, respectively

Permittee: Comcast - S18/T48S/R41E

CAS PROJECT NO. 15-1826

Dear Board of Supervisors:

We have reviewed a ROW permit application submitted by AT&T via DraftPros, Inc for a trench installation consisting 1 – 69 LF of 2" HDPE Conduit & 1 - 70 LF of 4" PVC Conduit under SWCD Canal "RR" East of NW 120th Ave & West of Cora Ridge Dr, respectively. The applicant has met SWCD applicable subaqueous criteria and we recommend that the SWCD Board of Supervisors issue a Right-of-Way Permit to the applicant, subject to the following Special Conditions to be made part of the Permit:

- 1. All work must be in compliance with the latest SWCD Permit Criteria Manual.
- 2. Permittee will ensure that all necessary Sediment & Erosion Control devices will be utilized at the SWCD right-ofway during construction.
- 3. Trash bond (\$2,500) shall be submitted prior to permit issuance and the Contractor shall repair and replace any SWCD facilities damaged during construction at no cost to the District.
- 4. A copy of Record As-builts and Engineer Certification shall be provided to SWCD upon completion of all work.
- 5. All applicable permits and approvals for Work shall be obtained.
- 6. All disturbed areas are to be restored.
- 7. SWCD shall be notified at least 48 hours prior to construction.

Sincerely.

**CRAIG A. SMITH & ASSOCIATES** 

Orlando A. Rubio, PE

VP - Stormwater Engineering

**Enclosures: Plans** 

cc via e-mail: SWCD - Cory Selchan, WHA - Jamie Sanchez, Gianna Denofrio, CAS - Stephen C. Smith, PE

\\cas-file\Projects\Districts\Sunshine\_Water\_Control\19-2064-1CP-SWCD Non recovery\01-RIGHT-OF-WAY\2024\15-1826-ATT-A02PQLA\04-Correspondence\02-Letters\15-1826-ATT-A02PQLA.docx









#### DESCRIPTION

AT&T PROPOSES TO INSTALL 139' OF CONDUIT WITHIN S.W.C.D. RIGHT OF WAY, SEE PLANS FOR LOCATION.

#### CONSTRUCTION NOTES

- RESTORATION MUST BE COMPLETED PER THE CITY'S REQUIREMENTS.
- VERIFY ALL MEASUREMENTS AND DISTANCES.
- CONTRACTOR SHALL MAINTAIN 1 FT MINIMUM HORIZONTAL SEPARATION FROM EXISTING UTILITIES AND 1-FOOT MINIMUM VERTICAL SEPARATION FROM EXISTING UTILITIES (WATER, SEWER, DRAINAGE, AND ALL OTHERS).
- HAND HOLE DENOTES LOCATION OF BORE PIT.
- KEEP WORK NO LESS THAN 10FEET FROM TREES.
- . NO PROPOSED RUNNING LINE CHANGES ARE TO BE DONE WITHOUT AT&T APPROVAL.
- MAINTAIN A MIN BENDING RADIUS OF 5' ON ALL DUCT CONFIGURATION.

	APWA COLOR CODES		
COLOR	DESCRIPTION		
RED	ELECTRIC POWER LINES (CABLES, CONDUIT & LIGHTING CABLES		
ORANGE	TELECOMMUNICATION (ALARM OR SIGNAL LINES, CABLES OR CONDUIT)		
YELLOW	NATURAL GAS, OIL, STEAM, PETROLEUM OR GASEOUS OR FLAMMABLE MATERIAL		
GREEN	SEWER AND DRAIN LINES		
BLUE	POTABLE WATER		
PURPLE	RECLAIMED WATER, IRRIGATION, AND SLURRY LINES		

	LOCATION MAP	
Deficiency of the second secon	0 0	
	0 0	——————————————————————————————————————
S.W	V.C.D. REQUIRED	
ROUTES DATA	Q	SYMBOI  D  SYMBOI  D  S  B  B

	BROWARD COUNTY UTILITY CONTACTS	
COMPANY	ENGINEERING & SURVEYING CONTACT	PHONE
COMCAST CABLE CATV/FIBER UTILITY	LEONARD MAXWELL - NEWBOLD	(954) 447-8405
AMERICAN TRAFFIC SOLUTIONS	SANTIAGO MARTINEZ	(460) 596-4595
FPL-FIBERNET	DANNY HASKETT	(305) 552-2931
FPL-BROWARD	ERNESTO DOMINGUEZ	(954) 561-3088
TECO PEOPLES GAS SOUTH FLORIDA	YVONNE GOLDMAN	(954) 453-0824
LEVEL3 COMMUNICATIONS	NETWORK RELATIONS	(877) 366-8344 EXT. 2
BROWARD COUNTY TRAFFIC ENGINEERING DIVISION (STCD)	ROBERT BLOUNT	(954) 847-2745
AT&T DISTRIBUTION	OTIS KEEVE, BROWARD	(954) 723-2540

### UG CONSTRUCTION NOTES:

- RESTORE ALL SURFACES TO EQUAL OR BETTER CONDITION.
- VERIFY ALL MEASUREMENTS AND DISTANCES.
- HH DENOTES LOCATION OF BORE PIT.
- KEEP WORK NO LESS THAN 10FEET FROM
- NO PROPOSED RUNNING LINE CHANGES ARE TO BE DONE WITHOUT AT&T
- MAINTAIN A MIN BENDING RADIUS OF 5' ON ALL DUCT CONFIGURATION.
- EXISTING UTILITY LOCATIONS OBTAINED FROM RECORD DRAWINGS AND/OR PROVIDED BY DEVELOPMENT ENGINEER.

ALL FACILITIES SUBJECT TO FIELD VERIFICATION.

LINETYPE	DESCRIPTION
——Е——	POWER UNDERGROUND
SL	STREET LIGHT
TRF	TRAFFIC
т	TELCO
TVTV	CABLE TV
FOC—FOC—	EXISTING FIBER OPTIC CABLE
BOC BOC	EXISTING BURIED CABLE
G	GAS PIPE
——SAN——	SANITARY SEWER
D	STORM SEWER
FM	FORCE MAIN
W	WATER MAIN
REW—REW—	RECLAIMED WATER
	CENTER LINE
ROW	RIGHT OF WAY
LAROW	LIMIT ACCESS RIGHT OF WAY
EOP—EOP—	EDGE OF PAVEMENT
	SIDEWALK
	UTILITY EASEMENT
PL	PROPERTY LINE
XXX	CHAIN FENCE
	WOOD FENCE
0 0 0 0	GUARD RAIL
	RAIL ROAD
	MISSILE BORE
DB	DIRECTIONAL BORE
UG	TRENCH
A A	AERIAL
B0	DIRECT BURIED

SYMBOL	DESCRIPTION
P	POWER MANHOLE
×	POWER TRANSFORMER
	TRAFFIC SIGNAL CABINET
)X—∳	STREET LIGHT
Ø	WATER VAULT/SPRINKLER
H	WATER METER
0	FIRE HYDRANT
0	SANITARY SEWER MANHOLE
<b>a</b>	STORM SEWER MANHOLE
22	CATCH BASIN
	CULVERT
0	TELCO MANHOLE
T	TELCO PEDESTAL
ТВ	TELCO BOX
G	GAS VALVE
EI3	PROPOSED NEW HANDHOLE
EIB	PROPOSED NEW HANDHOLE ON CONCRETE
EIB	PROPOSED NEW RATE HANDHOLE ON CONCRETE
<b>EI3</b>	PROPOSED NEW HANDHOLE ON ASPHALT
	REMOVE & RESTORE CONCRETE
	REMOVE & RESTORE ASPHALT
<b>SS</b>	PROPOSED BORE PIT
EIB	EXISTING HANDHOLE
(MP)	PROPOSED NEW MANHOLE
(MB)	EXISTING MANHOLE
1×	WOOD JOINT POLE
10	CONCRETE JOINT POLE
IS	METAL JOINT POLE
0	WOOD TELCO POLE
•	LIGHT POLE



### ATTSE

STATE:	DISTRICT:
FLORIDA	SOUTH FLORIDA
EXCHANGE:	WIRE CENTER:
	WFL118765
AT&T DESIGNER:	AT&T DESIGNER PHONE:
ALEX CARBONEL	786-338-1798

### PERMITS REQUIRED:

CHECK ALL	THAT APPLY
F.D.O.T.	

П	COUNTY	

CITY:	i-

OTHER: _	S.W.C.D.
NONE	

PCN: 4841 18 04 0040

### REVISIONS/APPROVALS

DATE	DESCRIPTION	INITIAL
01/31/24	REDESIGN	CF
02/29/24	REVISION	CF
04/15/24	REVISION	CF



CORAL SPRINGS 48S 41E Call before you dig.

BROWARD

4300 CORAL RIDGE DR

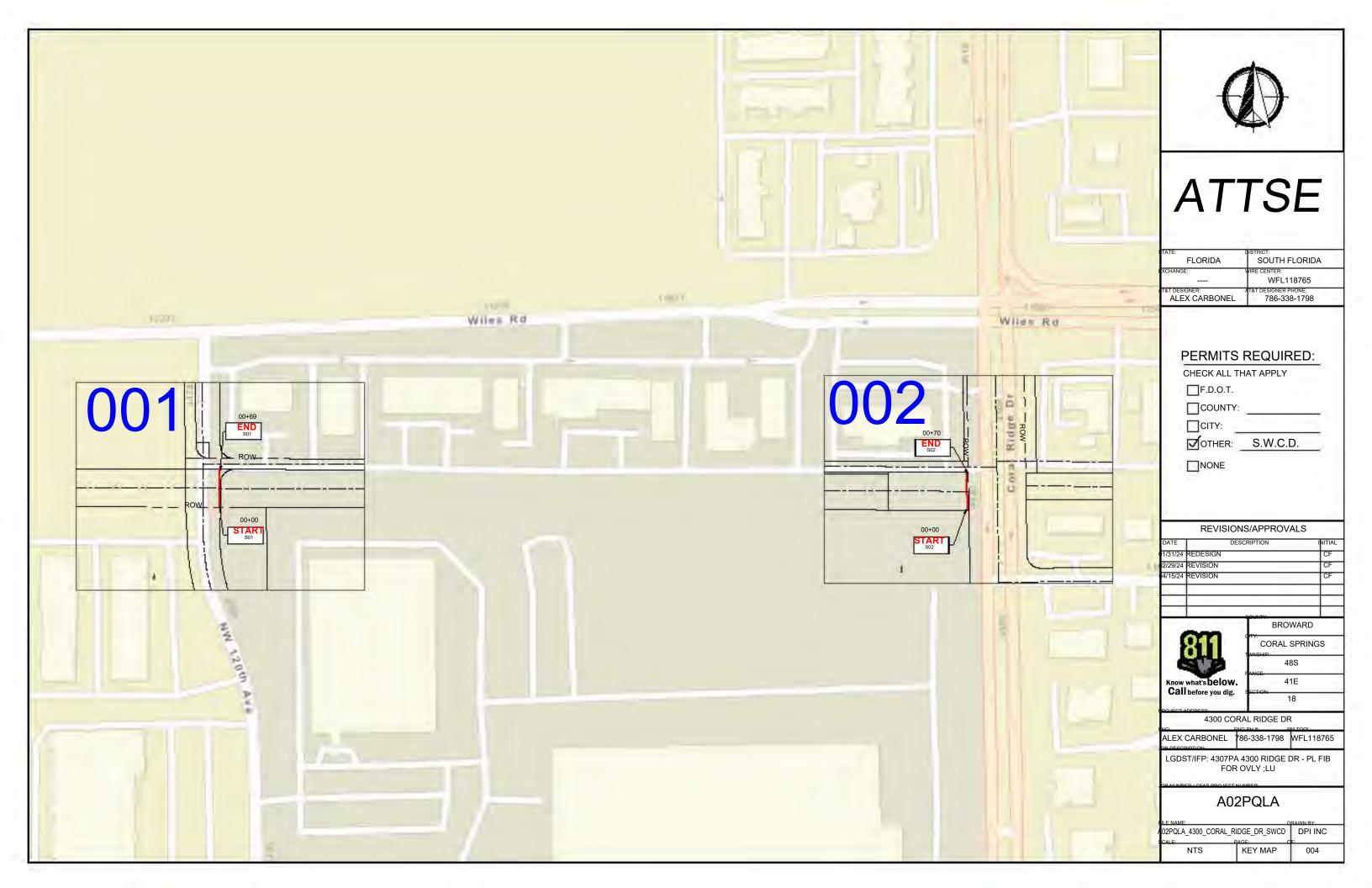
ALEX CARBONEL | 786-338-1798 | WFL118765

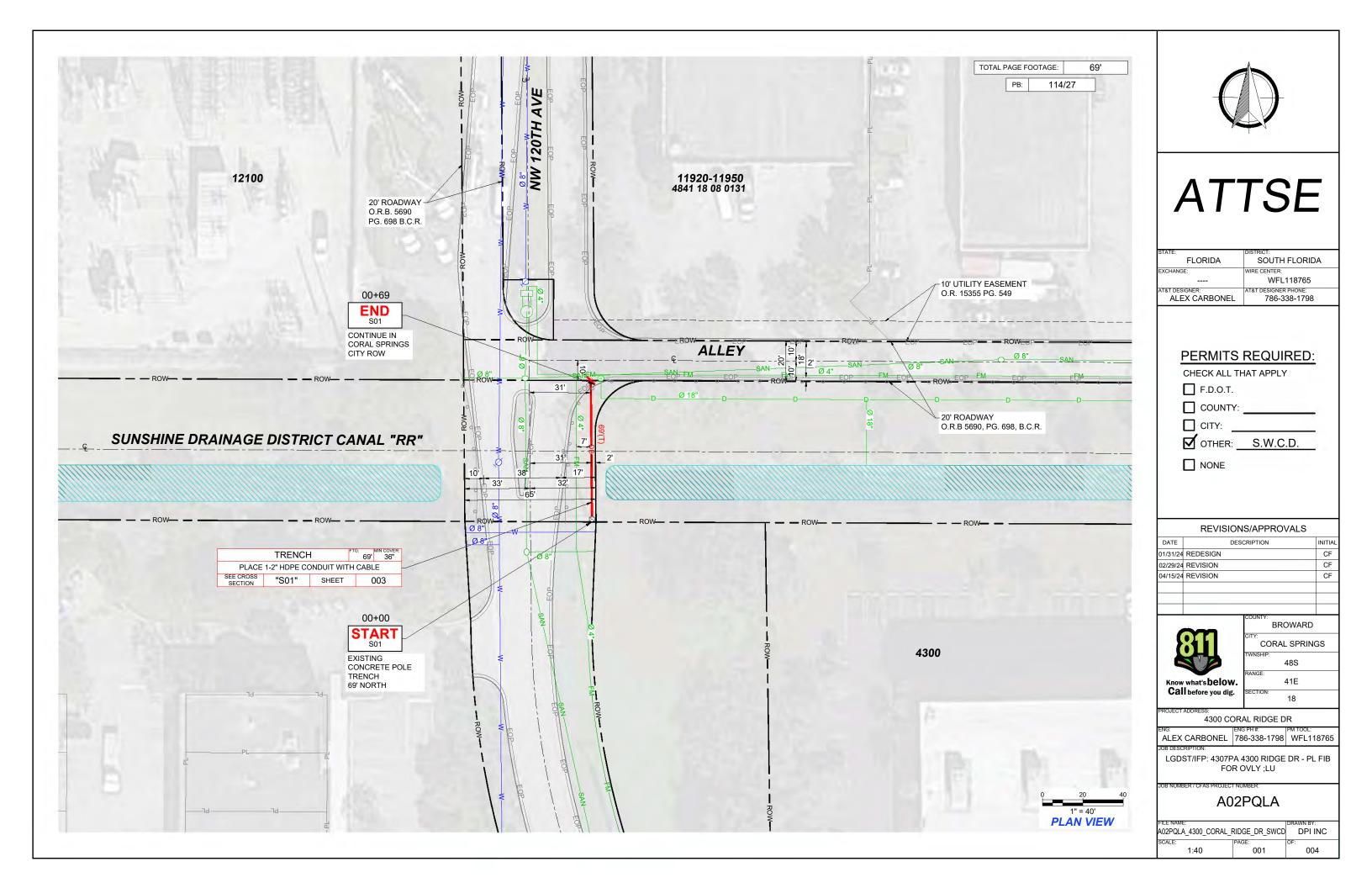
LGDST/IFP: 4307PA 4300 RIDGE DR - PL FIB

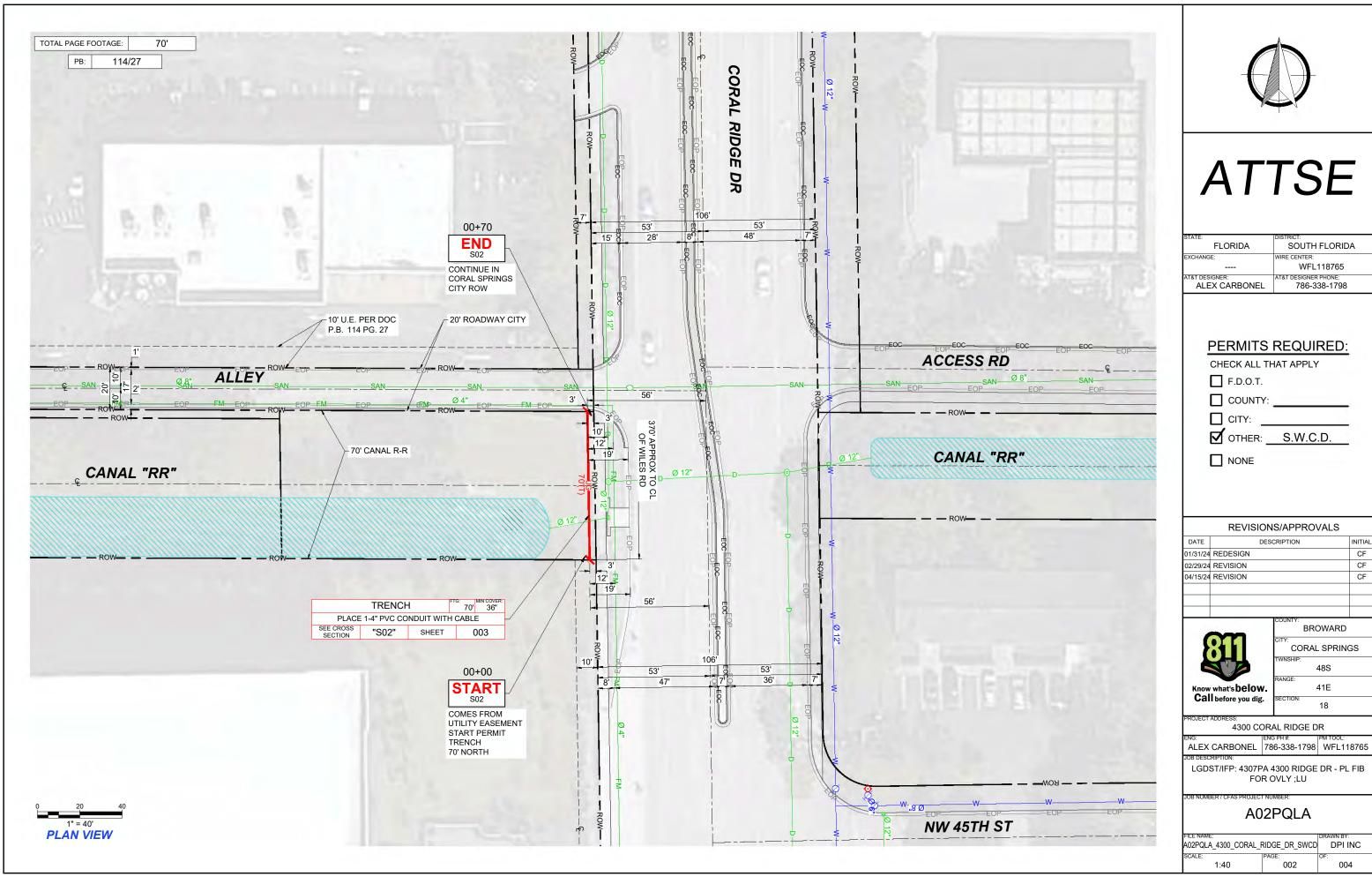
FOR OVLY ;LU

### A02PQLA

-ILE NAME:		DRAWN BY:
A02PQLA_4300_CORAL_F	RIDGE_DR_SWCD	DPI INC
SCALE:	PAGE:	OF:
NTS	COVER	004



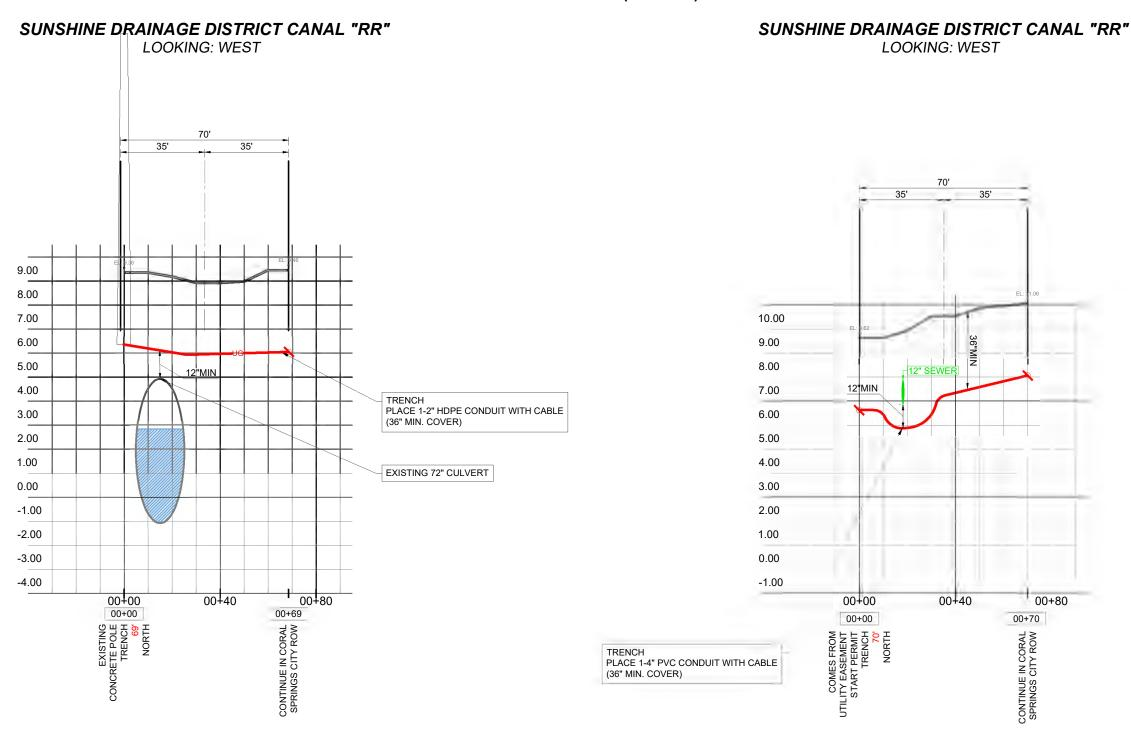




DATE	DESCRIPTION	INITIAL
01/31/24	REDESIGN	CF
02/29/24	REVISION	CF
04/15/24	REVISION	CF

CONTRACTOR SHALL VERIFY DEPTH OF ALL UTILITIES BEFORE COMMENCING

### **VERTICAL DATUM USED (NAVD88)**



### **CROSS SECTION VIEW "S01"**

HORIZONTAL SCALE 1" = 40' VERTICAL SCALE 1" = 4'

HORIZONTAL SCALE 1" = 40' VERTICAL SCALE 1" = 4'

**CROSS SECTION VIEW "S02"** 

### **ATTSE**

STATE:	DISTRICT:
FLORIDA	SOUTH FLORIDA
EXCHANGE:	WIRE CENTER:
	WFL118765
AT&T DESIGNER:	AT&T DESIGNER PHONE:
ALEX CARBONEL	786-338-1798

### PERMITS REQUIRED:

CHECK ALL THAT APPLY

F.D.O.T.
----------

COUNTY:

### \_\_\_\_\_ CITY: \_\_\_\_\_

OTHER: S.W.C.D.

### NONE

### REVISIONS/APPROVALS

DATE	DESCRIPTION	INITIAL
01/31/24	REDESIGN	CF
02/29/24	REVISION	CF
04/15/24	REVISION	CF



BROWARD CORAL SPRINGS

4300 CORAL RIDGE DR

ALEX CARBONEL 786-338-1798 WFL118765

LGDST/IFP: 4307PA 4300 RIDGE DR - PL FIB

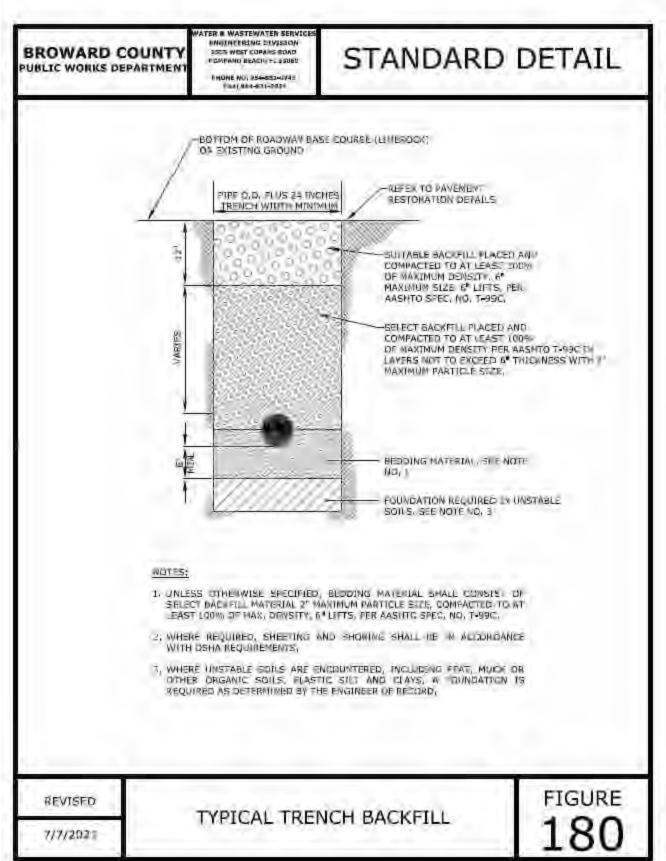
FOR OVLY ;LU

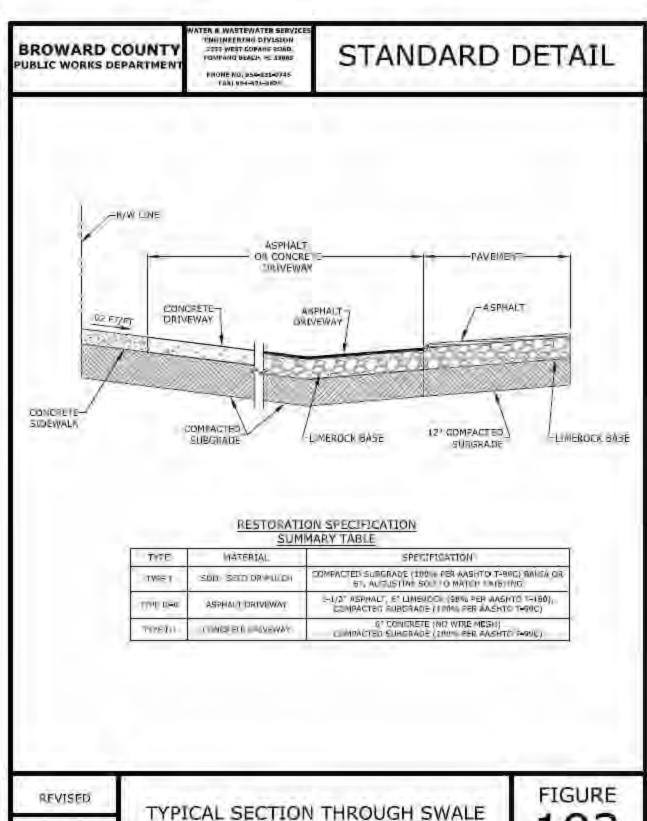
### A02PQLA

A02PQLA\_4300\_CORAL\_RIDGE\_DR\_SWCD DPI INC

### TYPICAL DETAILS

7/7/2021





### ATTSE

FLORIDA	SOUTH FLORIDA
EXCHANGE:	WIRE CENTER: WFL118765
AT&T DESIGNER: ALEX CARBONEL	1781 DESIGNER PHONE: 786-338-1798

### PERMITS REQUIRED:

CHECK ALL THAT APPLY

F.D.O.T.

COUNTY:

CITY: OTHER: S.W.C.D.

NONE

### REVISIONS/APPROVALS

DATE	DESCRIPTION	NITIAL
1/31/24	REDESIGN	CF
2/29/24	REVISION	CF
04/15/24	REVISION	CF



**BROWARD** 

Know what's below. Call before you dig.

CORAL SPRINGS 48S 41E

4300 CORAL RIDGE DR

ALEX CARBONEL 786-338-1798 WFL118765

LGDST/IFP: 4307PA 4300 RIDGE DR - PL FIB FOR OVLY :LU

### A02PQLA

02PQLA_4300_CORAL_RIDGE_DR_SWCD		DPI INC	
NTS	004	004	

# STAFF REPORTS E

RETURN TO: Sunshine Water Control District 2300 Glades Road, Suite 410W Boca Raton FL 33431

### OBSTRUCTIONS REMOVAL AGREEMENT – OPTION 2

THIS AGREEMENT made and entered into this \_\_\_\_ day of May 2024, by and between <u>Sara Garonce and Steven Garonce</u> (hereinafter referred to as "Owner") whose address is **8976 NW 25 CT. Coral Springs, FL 33065** and the SUNSHINE WATER CONTROL DISTRICT (hereinafter referred to as "District") whose address is 2300 GLADES ROAD, SUITE 410W, BOCA RATON FL 33431

#### WITNESSETH:

WHEREAS, Owner holds title to a certain parcel of real estate more particularly described as:

FOREST HILLS WEST 74-38 B PORTION OF LOT 16 DESC AS COMM SE COR OF SAID LOT,WLY 37.295 TOPOB,CONT WLY 57.025 TO SW COR OF SAID LOT,NLY 135.045 TO NW COR OF SAID LOT,ELY 57.809 TO P/C, SWLY ALG ARC 30.145,SWLY 11.15, SLY 100 TO POB BLK 1

(hereinafter referred to as the "Property"), and

WHEREAS, the Property is encumbered by a certain right-of-way/easement (hereinafter referred to as the "ROW/Easement"), such Easement being for the benefit of the District and its drainage system, and

WHEREAS, the ROW/Easement has been obstructed by the unauthorized growth of vegetation and/or construction of structures within said ROW/Easement; and

WHEREAS, Owner, pursuant to Option 2 of the District's Right-of-Way/Easement Clearing Policy, elects to have the District remove said obstructions at the District's expense,

NOW THEREFORE, for and in consideration of the covenants set forth herein, Owner hereby agrees as follows:

- 1. The foregoing recitals are true and correct and are incorporated herein by reference.
- 2. The District will remove all obstructions located in the ROW/Easement at the District's expense subject to the terms herein. For purposes of this Agreement, "obstructions" shall be defined as all vegetation and all structures located on District property that prevent required maintenance and present a threat to human life, property, public health and safety, as depicted on Attachment A hereto. The District shall have sole discretion to determine what constitutes an obstruction pursuant to this Agreement.

- 3. The District's obligations pursuant to this Agreement are limited to a single, one-time-only removal of obstructions existing within the ROW/Easement at the time of this Agreement. The District shall not be obligated to remove, at its expense, obstructions placed within the ROW/Easement by Owner subsequent to the execution of this Agreement.
- 4. Subsequent to District's removal of existing obstructions from the ROW/Easement, Owner shall be required to maintain and mow the grassy areas within the ROW/Easement that remain adjacent to his/her property and keep the same free from all structures and growth of vegetation which may become obstructions of the ROW/Easement. Failure of Owner to comply with this requirement shall constitute a material breach of this Agreement and Owner shall be liable to the District for all costs associated with District's having to remove any subsequent obstructions or perform required maintenance.
- 5. If the District notifies Owner that he/she is in material breach of this Agreement and Owner fails to remedy the identified breach by removing the obstruction or performing the required maintenance within 30 days of receipt of notice, the District shall take all necessary steps to resolve the obstruction and Owner shall be invoiced and/or assessed on the Broward County tax roll the cost for the removal of all obstructions and/or performance of required maintenance, as well as any related administrative or legal fees that may be incurred by the District.
- 6. This Agreement shall be binding upon the Owner, its heirs, successors, legal representatives and assigns. This Agreement shall run with the title to the Property and shall forever benefit the District and bind the Owner and all future owners of the Property, including without limitation, their heirs, successors, legal representatives and assigns. This Agreement shall be recorded in the property records of Broward County, Florida and will become a legal obligation of the Property in perpetuity.
- 7. Owner for itself and on behalf of all future owners of the Property, hereby agrees to indemnify and hold the District harmless from and against any and all liabilities, damages, claims, costs and expenses, including attorney's fees, which may be imposed upon or asserted against the District arising from or in any way connected with the District's removal of obstructions within the ROW/Easement and/or related to Owner's subsequent maintenance of the ROW/Easement.
- 8. To the extent the terms of this Agreement vary from the District's Right-of-Way/Easement Policy, the terms of this Agreement shall prevail.
- 9. This Agreement may only be amended by written mutual consent of the District and Owner.
- 10. This Agreement shall be governed by the laws of the State of Florida. Venue for enforcement of this Agreement shall be in Broward County, Florida.

IN WITNESS WHEREOF, the Owner has executed this Agreement as of the date first above written.

OWNER: Owner Signature	Owner Name (Printed)
Owner Signature	Owner Name (Printed)
WITNESS: Witness Signature	Witness Name (Printed)
STATE OF FLORIDA COUNTY OF BROWARD  The foregoing instrument was acknowledged by the foregoing by the foregoing instrument was acknowledged by the foregoing instrument was acknowledged by the foregoing by the foregoing instrument was acknowledged by the foregoing by the foreg	of who is/are
Notary Signature  Print Name (MAPP)  Notary Public - State of Flor  Commission No.	MARY P. PETRIE Notary Public, State of Florida Commission# HH 454609 My comm. expires Oct. 16, 2027

My Commission Expires: Oct. 16. 2027

District Manager Signature	District Manager Name (Printed)
WITNESS:	
Witness Signature	Witness Name (Printed)
Witness Signature	Witness Name (Printed)
STATE OF FLORIDA COUNTY OF BROWARD	
The foregoing instrument was acknown 20, by	wledged before me thisday of,, of the Sunshine
20, by Water Control District who is personally kno	own to me and who did not take an oath.
Notary Signature	
Print Name Notary Public - State o	of Florida
Commission No.	

My Commission Expires:

00040955-1 -4-


Exphibit A

Property Id: 484122070160

\*\*Please see map disclaimer



June 6, 2024



### **BOARD OF SUPERVISORS FISCAL YEAR 2023/2024 MEETING SCHEDULE**

### **LOCATION**

Sartory Hall, 10150 NW 29th St., Coral Springs, Florida 33065 1 to be determined

DATE	POTENTIAL DISCUSSION/FOCUS	TIME
October 11, 2023	Regular Meeting	6:30 PM
	2 1 22 3	6.00.004
November 8, 2023	Regular Meeting	6:30 PM
December 6, 2023	Regular Meeting	6:30 PM
December 13, 2023	Regular Meeting	6:30 PM
Rescheduled to December 6, 2023		
January 10, 2024	Regular Meeting	6:30 PM
January 10, 2024	negulai Weeting	0.30 FIVI
February 14, 2024	Regular Meeting	6:30 PM
Rescheduled to February 15, 2024		
Fabruary 15, 2024	Pagular Masting	C-20 DN4
February 15, 2024	Regular Meeting	6:30 PM
March 13, 2024	Landowners' Meeting & Regular Meeting	6:30 PM
April 10, 2024	401(a) Committee Meeting	6:00 PM
April 10, 2024	Regular Meeting	6:30 PM
April 10, 2024	Regular Weeting	0.50 1 101
May 8, 2024	Regular Meeting	6:30 PM
June 12, 2024	Regular Meeting	6:30 PM
July 10, 2024	Regular Meeting	6:30 PM
301y 10, 2027	regular meeting	3.30 1 111
August 14, 2024	Regular Meeting	6:30 PM
September 11, 2024 <sup>1</sup>	Regular Meeting	6:30 PM
rescheduled to September 12, 2024		

September 12, 2024 <sup>1</sup>	Public Hearing & Regular Meeting	5:30 PM